Hyperspectral – Infrared Imager (HyspIRI) Mission

Science Workshop 2010

HyspIRI Global Coverage, Data Management, and Downlink Approach

Michael Mercury with contributions from the HyspIRI Team



National Aeronautics and Space Administration

Jet Propulsion Laboratory California Institute of Technology Pasadena, California



HyspIRI Science Workshop 2010 **Ops Concept Overview**

- Frequent Global Coverage:
 - VSWIR: 19 day global revisit
 - TIR: 5 day global revisit (1 day view + 1 night view)
 - 60 m resolution over land and shallow ocean
 - 1 km resolution over deep oceans, Greenland and Antarctica
- Tracking Network Meets Needs
 - Stations at Svalbard and Poker Flats
 - Existing capability for 800 Mbps dual-pol X band
 - Sufficient contacts to reduce SSR size to 1 Tb
- **Regular On-Orbit Calibration of Instruments**
 - VSWIR: Weekly Solar view + Monthly Lunar View
 - TIR: Monthly Lunar View + Black Body and Deep Space views
- Data Latency Does Not Drive System

VSWIR Ops:

- Pointing strategy to reduce sun glint
- Surface reflectance in the solar reflected spectrum for elevation angles >20
- Avoid terrestrial hot spots





Jet Propulsion Laboratory California Institute of Technology Pasadena, California

HyspIRI Science Workshop 2010

Key Requirements & Drivers

	Requirement	Status	Risk	Mitigation
Revisit	VSWIR: minimum every 19 days TIR: Minimum every 5 days	Met Met	None None	None None
Coverage	Global: TIR, VSWIR	Met	None	None
Data Rate	368 Mbps over land	Met	None	None
Data Volume	1.7 Pb per year	Met	None	None
SSR Size	Minimize it to reduce cost and risk.	Met with 1 Tb	Need to identify specific device	Identify specific device

All data and coverage requirements are met.

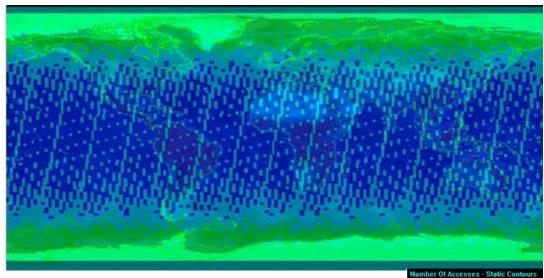


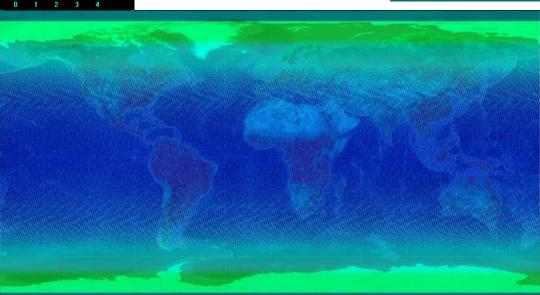
Space Administration Jet Propulsion Laboratory California Institute of Technology Pasadena, California

HyspIRI Science Workshop 2010 **HyspIRI Global Coverage**

 Due to the min 20 deg Sun elevation angle constraint on the VSWIR acquisition, the latitudes covered change with the seasons

VSWIR Coverage after 19 days



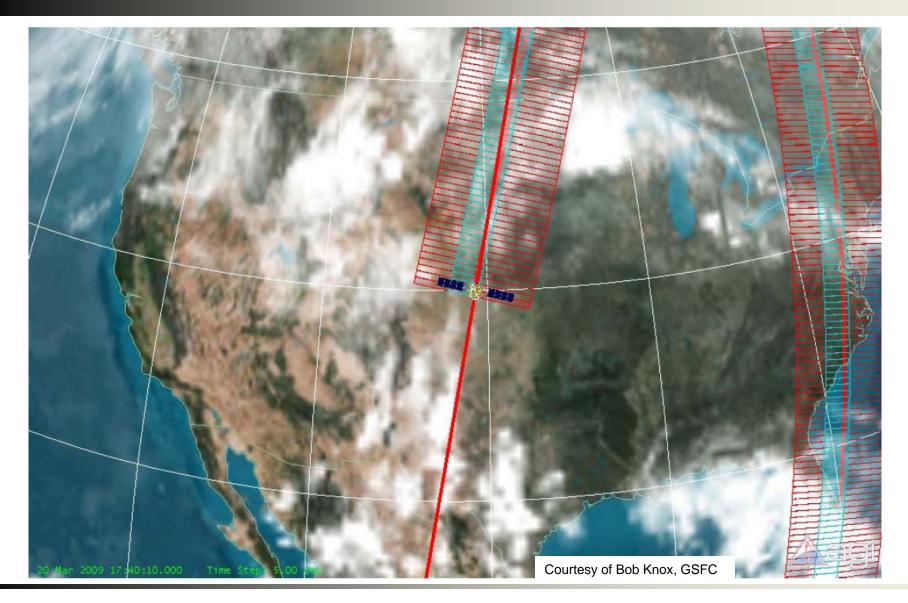


TIR Coverage after 5 days



Jet Propulsion Laboratory California Institute of Technology Pasadena, California

HyspIRI Science Workshop 2010 Swath Width Illustration



August 24-26, 2010 HyspIRI Science Symposium - Pasadena



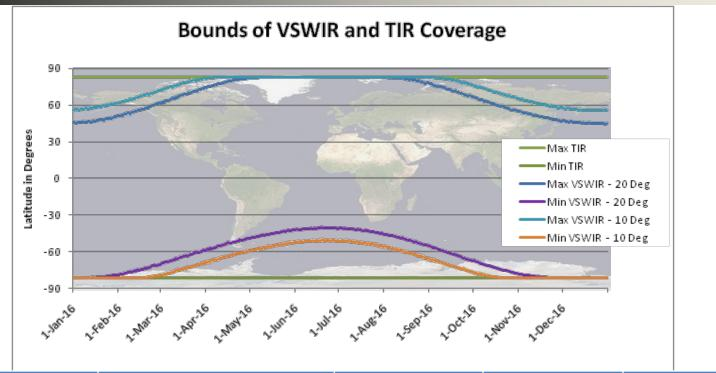
Jet Propulsion Laboratory California Institute of Technology Pasadena, California HyspIRI Science Workshop 2010

Coverage Video



Jet Propulsion Laboratory California Institute of Technology Pasadena, California HyspIRI Mission Concept Review

Coverage Change with Seasons



		VSWIR (20°)	VSWIR (10°)	TIR
Northern	Max Latitude [deg]	82.6	82.6	82.6
Hemisphere	Min Latitude [deg]	44.4	55.6	82.5
Southern	Max Latitude [deg]	-40.1	-50.1	-81.7
Hemisphere	Min Latitude [deg]	-81.8	-81.8	-81.8

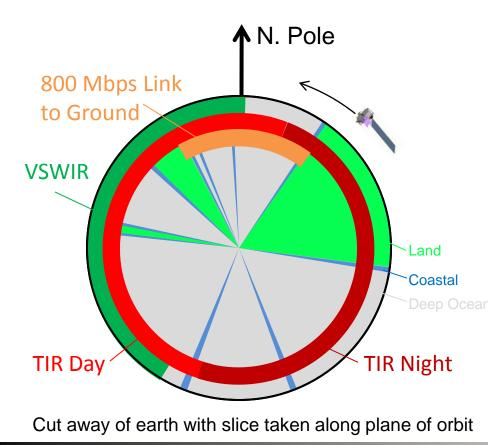


Space Administration Jet Propulsion Laboratory California Institute of Technology Pasadena, California

HyspIRI Mission Concept Review

Example Orbit

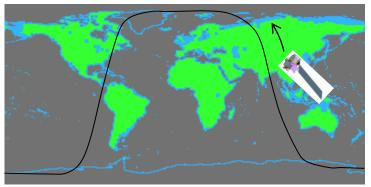
Instrument modes change multiple times each orbit, but are clearly defined by geography and spacecraft location



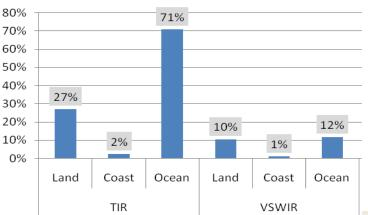
Instrument	Land	Coastal	Deep Ocean	Greenland	Antarctica		
VSWIR	60 m	60 m	1 km	1 km	1 km		
TIR	60 m	60 m	1 km	1 km	1 km		

Imaging Mode

Target Map



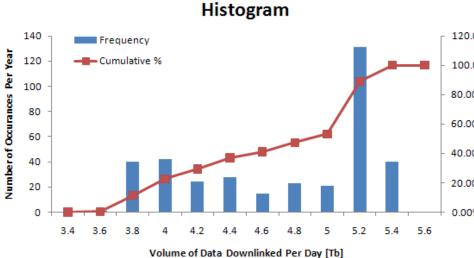


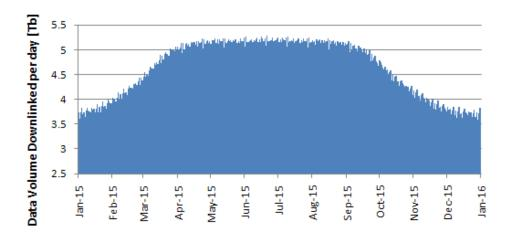




Jet Propulsion Laboratory California Institute of Technology Pasadena, California HyspIRI Mission Concept Review

Data Volume Analysis





.00%		Rate (Mbps)	On-board Compression
.00%	VSWIR: land	804.1	3:1
00%	VSWIR: shallow	865.9	3:1
10%	VSWIR: ocean	3.9	3:1
0%	TIR: land	130.2	2:1
)%	TIR: shallow	130.2	2:1
	TIR: ocean	0.6	2:1

	Avg (Tb)	Min (Tb)	Max (Tb)
Per Day	4.64	3.59	5.29
Per Orbit	0.31	0.00	0.81

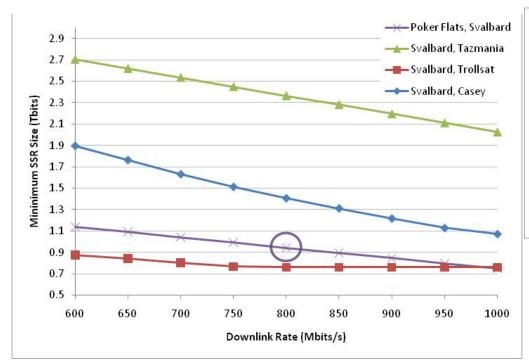
Total data volume for the 3 year mission: 5024 Tbits

August 24-26, 2010

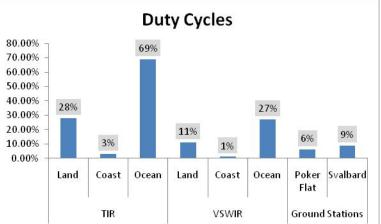


Jet Propulsion Laboratory California Institute of Technology Pasadena, California HyspIRI Science Workshop 2010

SSR Sizing



- 5° ground station mask
- 10 second acquisition time
- Any pass shorter than 250 seconds (incl. acquisition time) is not used
- 20 Deg VSWIR sun illumination angle constraint



	Rate	On-board Compression
VSWIR_land	804.1 Mb/s	3:1
VSWIR_shallow	865.9 Mb/s	3:1
VSWIR_ocean	3.9 Mb/s	3:1
TIR_land	130.2 Mb/s	2:1
TIR_shallow	130.2 Mb/s	2:1
TIR_ocean	0.6 Mb/s	2:1

Wrap Facto	ors
Contingency	30%
Overhead	10%



Jet Propulsion Laboratory California Institute of Technology Pasadena, California

HyspIRI Science Workshop 2010

Ground Station Options

Stations (Dlink rate Mbps)	# passes per year	# of passes per day	SSR Size [Tb]	Minimum Pass Duration [min]
Svalbard (800)	4783	13.1	2.6	4
Svalbard (800)	5398	14.8	2.2	0.5
Svalbard (800) + Poker Flat (800)	5879	16.1	1.9	8
Svalbard (800) + Poker Flat (800)	7375	20.2	1.3	6
Svalbard (800) + Poker Flat (800)	8375	22.9	0.9	4
Svalbard (800) + Poker Flat (800)	9106	24.9	0.9	0.5



National Aeronautics and Space Administration Jet Propulsion Laboratory

Jet Propulsion Laboratory California Institute of Technology Pasadena, California HyspIRI Mission Concept Review

Link Assumptions

Spacecraft To Ground

- 800 Mbps dual-pol X band to Poker Flat and Svalbard
- Analysis performed over one year of data
 - Assumes a 5 degree elevation mask at each ground station
 - Assumptions for contact threshold
 - 10 s acquisition time subtracted from each access
 - Throw out any contacts that are shorter than 4 minutes (after 10 s acquisition is subtracted)
- 1.67 Petabits of data must be downlinked each year
- Require 8375 contacts per year of varying duration (in minutes)
 - Minimum: 4, Maximum: 10.5, Mean: 10.4

Ground to Ground

- All data needs to be transferred to a science data processing center at JPL within 2 weeks of downlink
- Occasional high priority requests for a limited volume of regional data to JPL within 6-48 hours of downlink



National Aeronautics and Space Administration Jet Propulsion Laboratory

Jet Propulsion Laboratory California Institute of Technology Pasadena, California HyspIRI Mission Concept Review

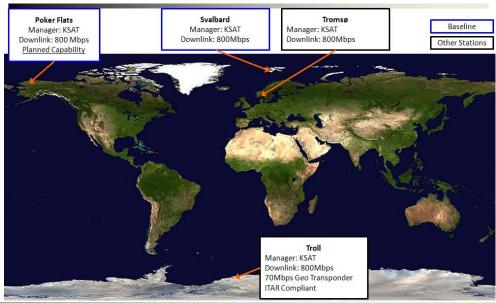
Managing Data Volume

Robust On-Board Storage

- On-board storage capacity
 - 1 Tb
 - 0.33 Tb/orbit
 - WorldView-1 and -2 have 2.2 Tb
 SSR
 - WorldView1: 0.33 Tb/orbit
 - WorldView2: 0.52 Tb/orbit
- 30% margin added to calculated required SSR size

Robust Downlink Design

- Downlink method
 - 800 Mbps, dual-pole X-band to Svalbard and Poker Flat (KSAT)
 - WorldView-1 and GeoEye-1 use similar downlink architecture
- Ground communications / latency
 - Back end infrastructure does not need upgrading to ensure timely delivery of data





Space Administration Jet Propulsion Laboratory California Institute of Technology Pasadena, California

HyspIRI Science Workshop 2010



- All Coverage, data management and downlink requirements met with baseline architecture:
- **Revisit and Coverage:**
 - 626 km altitude with VSWIR 150 km swath and TIR 600 km swath
- Data Rate / Data Volume / SSR Size
 - Svalbard and Poker Flat provide enough accesses to get down all 1674 Tb per year with a minimized SSR size

BACK UP



National Aeronautics and Space Administration

Jet Propulsion Laboratory California Institute of Technology Pasadena, California



Jet Propulsion Laboratory California Institute of Technology Pasadena, California HyspIRI Science Workshop 2010

Crude Sanity Check on Data Volume

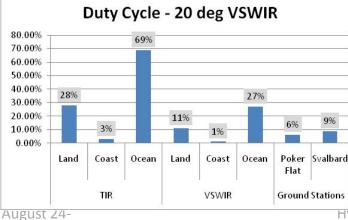
		VSWIR			TIR		
	Units	Land	Coast	Ocean	Land	Coast	Ocean
Uncompressed Data Rate	Mbps	804	866	4	130	130	1
Compression Factor		3	3	3	2	2	2
Compressed Data rate	Mbps	268	289	1	65	65	0.3
Duty Cycle	%	11%	1%	27%	28%	3%	69%
Data Volume Per Orbit	Tb	0.17	0.01	0.002	0.11	0.01	0.001
Total Data Volume Per Orbit	Tb	0.30					
Orbits Per Day		14.8					
Data Volume per Day	[Tb]	4.5					
Data Volume Per Year	[Tb]	<u>1630</u>					
Downlinks Per Year		8375					
Avg Downlinks Per Orbit		1.5					
Avg Downlink Duration	sec	621					
Downlink Rate	Mbps	800					
Available Downlink Vol.	Tb/year	<u>4162.911</u>					

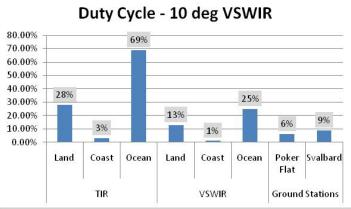


Jet Propulsion Laboratory California Institute of Technology Pasadena, California HyspIRI Science Workshop 2010 VSWIR Solar Constraint

• 800 Mbps dlink to Troll and Poker Flat

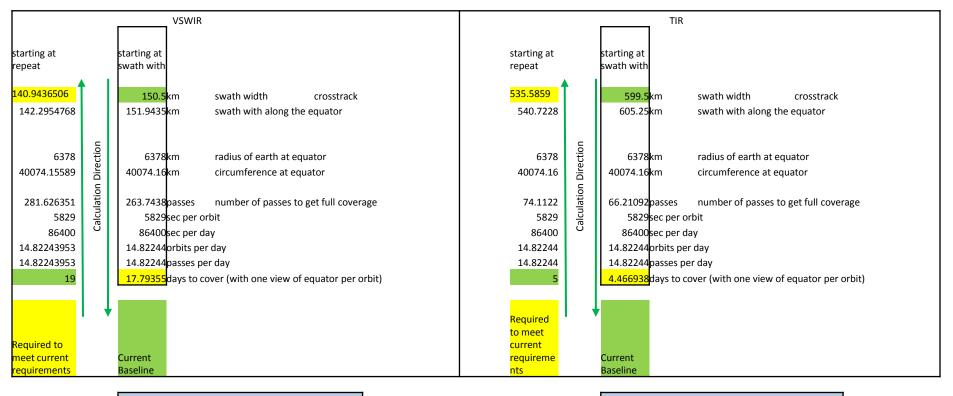
VSWIR min Solar illumination angle [deg]	Mission Data Volume [Tb per year]	VSWIR Land Duty Cycle [%]	VSWIR Ocean Duty Cycle [%]	SSR Size for no missed ground stations [Tb]
10	1904	13	27	1.0
20	1675	11	25	1.0
Difference	229 (12 %)	2 (15%)	2 (7%)	0 (0%)







Jet Propulsion Laboratory California Institute of Technology Pasadena, California HyspIRI Science Workshop 2010 Swath Overlap Calculation



6.35% of a swath Overlap between swaths

10.66% of a swath Mean overlap between swaths